


# Orienteering Event Safety Plan Mingus Meadows Jerome, Arizona




Event Director		Cell:	
Cell Reception	Cell coverage maps indicate 3 to 4 bar reception possible with coverage improving closer to main roads.		
Emergency Medical Service	Ambulance Police Fire Search		
For Responders	Event Location - Registration Table		
	The event is approximately 13 miles east of the Prescot approximately 13 miles west of Cottonwood/Clarkdale, Mingus Mountain summit and continue for about a quare Patch Campground turn left. Continue for 0.1 miles to	AZ on AZ-89A-S. Turn west at the rter mile. Just before the gate for Potato	
Event Location (UTM)	394074.12, 3841123.05		
Event Location (Lat/Long)	34.706666, -112.156670 34°42'24.0"N 112°09'24.0"W		
Event Location (Directions)	<ul> <li>From State Route 89A near the Mingus Summit Picnic/Rest Area</li> <li>Turn west on Forest 104 Route continue for about a quarter mile.</li> <li>Just before the gate for Potato Patch Campground turn left.</li> <li>Continue for 0.1 miles to the end of the pavement.</li> <li>The gravel parking area here is the staging area for Mingus Meadows.</li> </ul> An orange and white orienteering sign will mark the entrance to the road on the event day.		
	Contacts		
Local Emergency Room Hospital	Yavapai Regional Medical Center East Campus Emergency Room 7700 Florentine Rd, Prescott Valley, AZ 86314 (9280 445 2700	Approximately 17 miles  Directions: see Attachment 1	
Local Emergency Room Hospital (ALTERNATE)	Verde Valley Medical Center Emergency Department 269 S Candy Ln, Cottonwood, AZ 86326 (928) 639 6172	Approximately 17 miles  Directions: see Attachment 1A	
Police Department	Jerome Police Department 305 Main St, Jerome, AZ 86331 (928) 634 8992		
Fire Department	Jerome Volunteer Fire Department 101 Main St, Jerome, AZ 86331 (928) 649 3034 - non emergency		



## Orienteering Event Safety Plan

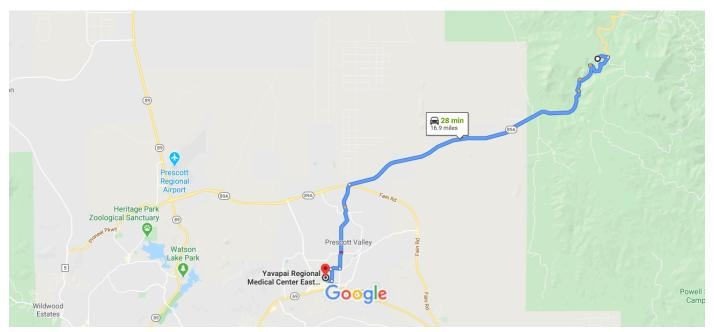
Safety Plan Mingus Meadows Jerome, Arizona



Attachment 1 Map to Local Emergency Hospital

### Google Maps

## **34.706666, -112.156670 to Yavapai Regional** Drive 16.9 miles, 28 min Medical Center East Campus Emergency Room



Map data ©2020 Google 2 mi \_\_\_\_\_

#### 34.706666, -112.156670

#### Continue to AZ-89A S

1	1.	Head east	2 min (0.4 mi)
Ļ	2.	Turn right	0.1 mi
Ļ	3.	Turn right onto AZ-89A S	0.3 mi
			——— 16 min (12.1 mi)

#### Continue on N Robert Rd to your destination

11 min (4.4 mi)

4. Use the right lane to turn slightly left onto N Robert Rd

1 Pass by Domino's Pizza (on the right in 2.3 mi)

3.2 mi

5. Turn right onto E Lakeshore Dr0.3 mi

1 of 2 6/9/20, 6:46 PM

4	6.	Turn left onto N Windsong Dr	
L,	7.	Turn right	— 0.5 mi
L,	8.	Turn right	— 0.2 mi
	0	Destination will be on the left	— 0.2 mi

#### Yavapai Regional Medical Center East Campus Emergency Room

7700 Florentine Rd, Prescott Valley, AZ 86314


These directions are for planning purposes only. You may find that construction projects, traffic, weather, or other events may cause conditions to differ from the map results, and you should plan your route accordingly. You must obey all signs or notices regarding your route.

2 of 2 6/9/20, 6:46 PM



# Orienteering Event Safety Plan

Mingus Meadows Jerome, Arizona



Attachment 1A Map to ALTERNATE Local Emergency Hospital

<b>Q</b>	6.	At the traffic circle, take the 2nd exit ar AZ-89A N	nd stay on
Ф	7.	At the traffic circle, take the 2nd exit ar AZ-89A N	o.7 mi nd stay on
Ф	<ul> <li>8. At the traffic circle, take the 2nd exit and stay of AZ-89A N</li> </ul>		0.7 mi nd stay on
Cont	inue	on S Willard St. Drive to E Beech St	0.8 mi
4	9.	Turn left onto S Willard St	- 1 min (0.3 mi)

## Verde Valley Medical Center Emergency

10. Turn left toward E Beech St

11. Turn right onto E Beech StDestination will be on the left

269 S Candy Ln, Cottonwood, AZ 86326

Department

These directions are for planning purposes only. You may find that construction projects, traffic, weather, or other events may cause conditions to differ from the map results, and you should plan your route accordingly. You must obey all signs or notices regarding your route.

2 of 2 6/9/20, 7:05 PM

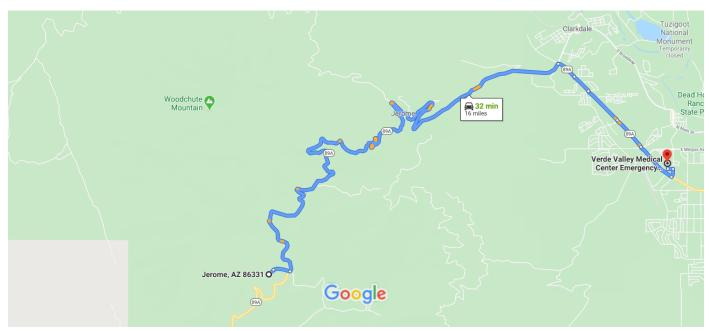
492 ft

420 ft

## Google Maps

#### Jerome, Arizona 86331 to Verde Valley **Medical Center Emergency Department**

Drive 16.0 miles, 32 min



Map data ©2020 Google 1 mi ∟

#### Jerome

Arizona 86331

#### Continue to AZ-89A N

			2 min (0.4 mi)
1	1.	Head east	
			0.1 mi
<b>L</b>	2.	Turn right	
			0.3 mi

Follo	w A	Z-89A N to S Willard St in Cottonwood	
4	3.	Turn left onto AZ-89A N	- 30 min (15.3 mi)
Ф	4.	At the traffic circle, take the 1st exit a AZ-89A N	nd stay on
Ф	5. At the traffic circle, take the 2nd exit and stay on AZ-89A N		o.4 mi and stay on
			0.4 mi

1 of 2 6/9/20, 7:05 PM